

		REMARKS (Rocksrd-BHTV.LGX) ROBERTSON GEOLOGGING TECHNOLOGY
Τ		

ВНТУ	ROCKS ROAD	OTHER SERVICES	Elev KB 0.00 DF 0.00 GL 0.00		TO (ft) SIZE (inch) WEIGHT (lb) FROM (ft) TO (ft)	
	ROBERTSON GEOLOGGING LIMITED	COMPANY UNAVCO WELL Rocks Road FIELD San Juan Bautista LOCATION LAT.: LONG.:	Perm. Datum Top of Casing Log. Datum Drill Datum	DATE RUN# TYPE OF LOG DEPTH DRILLER (ft) DEPTH LOGGER (ft) LOG SHALLOW (ft) FLUID IN HOLE SALINITY DENSITY LEVEL MAX TEMP.(°C) RIG TIME RECORDED BY	RUN# BIT (inch) FROM (ft) TC	


Log presentation File Page 2 of 27




Log presentation File Page 3 of 27




Log presentation File Page 4 of 27




Log presentation File Page 5 of 27




Log presentation File Page 6 of 27




Log presentation File Page 7 of 27




Log presentation File Page 8 of 27




Log presentation File Page 9 of 27




Log presentation File Page 10 of 27







Log presentation File Page 12 of 27




Log presentation File Page 13 of 27




Log presentation File Page 14 of 27




Log presentation File Page 15 of 27




Log presentation File Page 16 of 27




Log presentation File Page 17 of 27



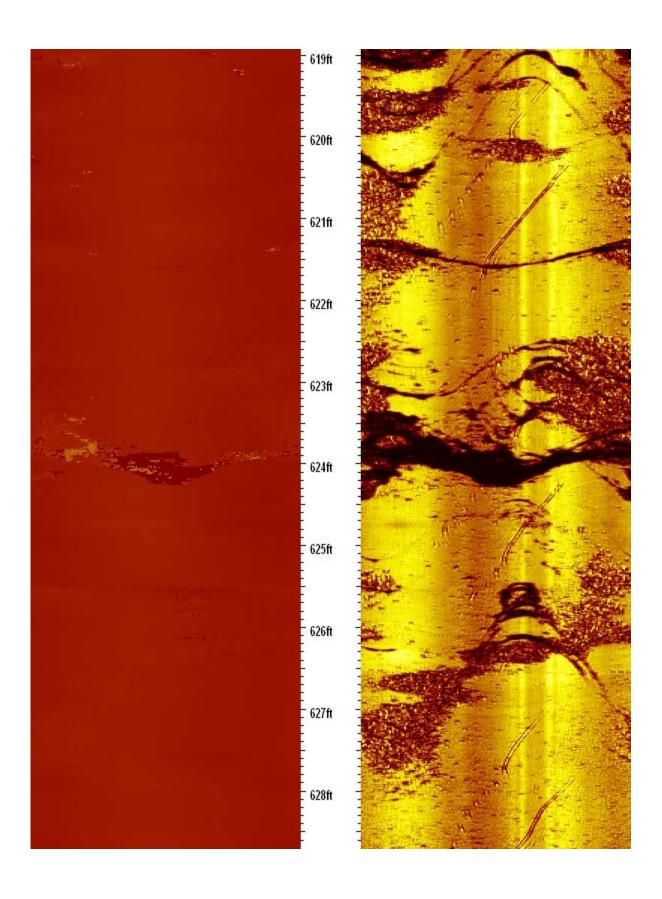
Log presentation File Page 18 of 27




Log presentation File Page 19 of 27



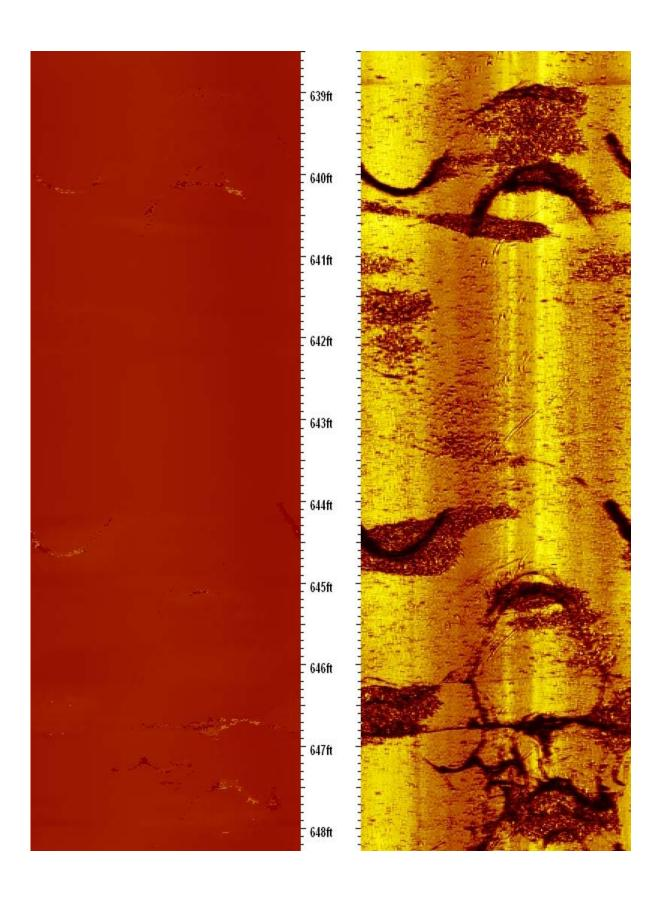
Log presentation File Page 20 of 27



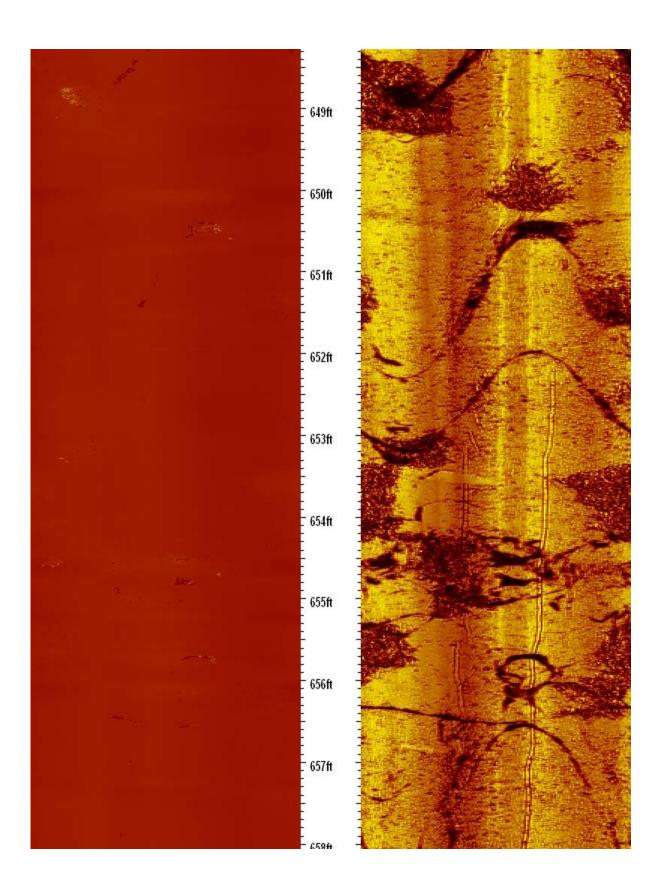
Log presentation File Page 21 of 27



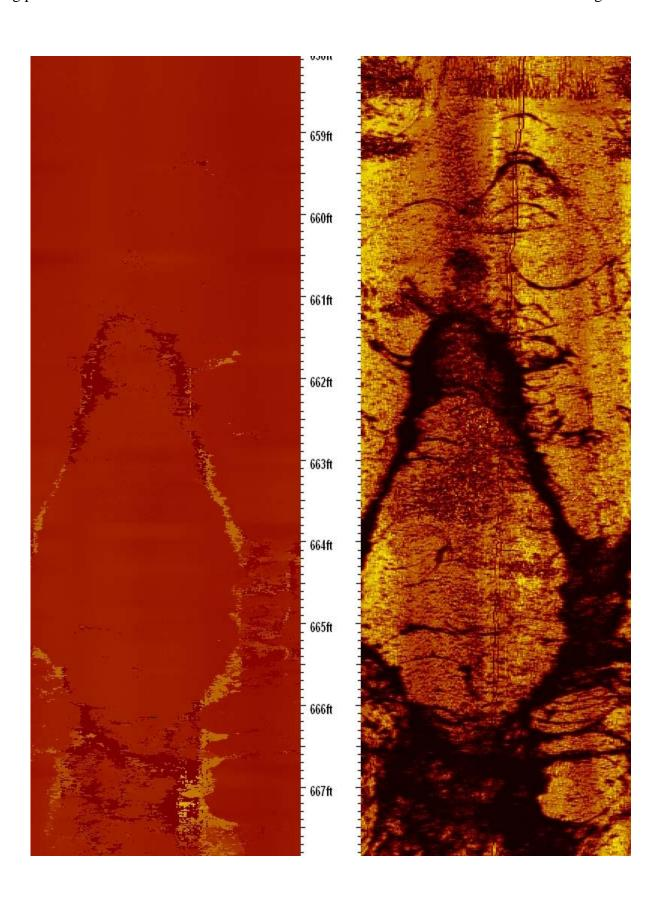
Log presentation File Page 22 of 27




Log presentation File Page 23 of 27




Log presentation File Page 24 of 27



Log presentation File Page 25 of 27



Log presentation File Page 26 of 27



Log presentation File Page 27 of 27

